Pre-Submittal Conference City & County of Orangeburg -Orangeburg Stormwater Improvements D30-N055-PG

Monday, July 7th at 1:00pm



S.C. Office of Resilience (SCOR)



Key Staff:

Ben Duncan, Chief Resilience Officer
Ran Reinhard, Director of Operations
Phleisha Lewis, Mitigation Director
Pam Kendrick, Infrastructure & Environmental Program Manager
Shakota Johnson, Infrastructure Project Manager
Lisa Falta, EIT, Engineering Associate
Phil Gerald, P.E., S.C. Office of State Engineers (OSE)

SCOR's HUD Funded CDBG-Mitigation Program

- Funded through SCOR's Housing and Urban Development (HUD) Community Development Block Grant – Mitigation (CDBG-MIT) Program
 - Federal Registers 84 FR 45838 and 86 FR 561
- SC Office of Resilience (SCOR) designated \$100 million of the HUD CDBG-MIT funds for stormwater infrastructure projects.
- Funds must be expended, and projects must be closed out by <u>December 31, 2032.</u>
- HUD CDBG-MIT funds are subject to the many crosscutting requirements, including but not limited to:
 - Davis Bacon Act
 - Section 3
 - HUD Environmental Review (24 CFR Part 58)

Eligible Applicants:

• UGLG's

Eligible Activities:

- ✓ Engineering & Environmental fees
- Construction costs for infrastructure improvements
- Cost for acquisition of land for project purposes
- ✓ Infrastructure improvement
- Road repairs and upgrades that interact directly with stormwater infrastructure projects
- Implementation of incentive and educational programs

Ineligible Activities:

x Maintenance & Operation Activities

Overview | Orangeburg Stormwater Improvements

CDBG-MIT Awards:

- ✓ Orangeburg County Warren Street (\$1,262,034.54)
- ✓ Orangeburg County Ellis Avenue (\$2,264,449.50)
- ✓ City of Orangeburg Adden Street (\$1,664,468.16)

Awarded as State-Run

Projects:

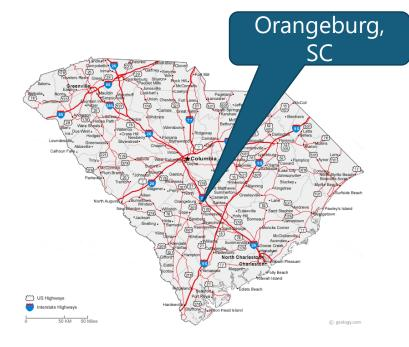
- ✓ Projects run by SCOR
- County and City participate throughout
- ✓ SCOR follows state procurement regulations.
- ✓ Utilize S.C. Office of State Engineers (OSE) Contracts
- ✓ Must follow S.C. OSE Bid Process

Project Backgrounds:

- SCOR previously awarded a HUD CDBG-MIT Plans & Studies Grant to:
 - The City of Orangeburg for a Storm Drainage Study; and
 - Orangeburg County for an H&H Study
- The 3 awarded projects identified in this RFQ were recommended projects in their respective studies.
- The completed studies can be found here: <u>Orangeburg County H&H</u> <u>Study & City of Orangeburg Storm Drainage Study</u>.

Project Grant Awards:

- SCOR has awarded CDBG-MIT Infrastructure grants to the County and the City for three individual stormwater improvement projects.
- SCOR is procuring engineering & design services for all three individual projects under one RFQ and contract as the projects are geographically related.



Project Overview | Orangeburg County – Warren Street

Project Location:

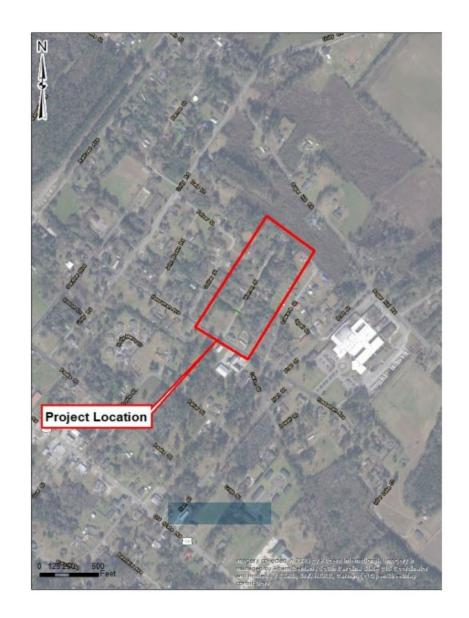
Warren Street is a two-lane state-owned road located in the western portion of the town of Holly Hill in Orangeburg County, S.C.

Project Description

The existing stormwater system is undersized and cannot accommodate stormwater volumes from a 10-year storm event. As a result, heavy rainfall events can cause flooding on the residential properties along Warren Street that prevents residents from being able to access their properties or leave their homes

Proposed solution should achieve flood protection from a 25year, 24-hour storm or greater, if feasible, via grey and green infrastructure improvements such as:

- New/upsized stormwater pipes
- New/additional structures
- New curb and gutter
- Drainage ditch/channel improvements



Project Overview | Orangeburg County – Ellis Street

Project Location:

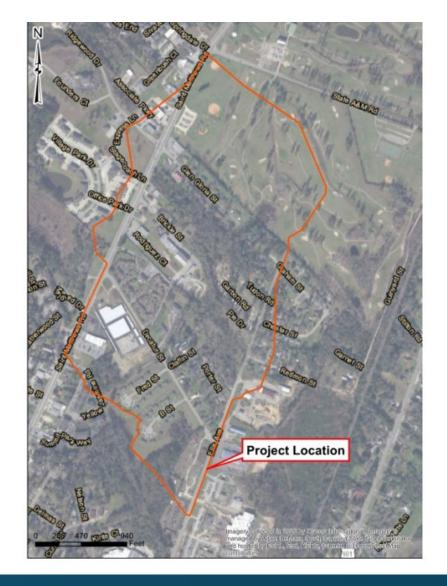
Ellis Avenue is a two-lane, state owned, local street in Orangeburg County just outside of the City limits.

Project Description:

The existing stormwater infrastructure system cannot accommodate stormwater runoff for 10-year and 25-year storm events, resulting in water ponding on the road and on adjacent properties. The County's access to their maintenance facility, located within the project area, is reduced or restricted during heavy rainfall events due to flooding in the roadways.

Proposed solution should achieve flood protection from a 25-year, 24-hour storm or greater, if feasible, via grey and green infrastructure improvements such as:

- New/upsized stormwater pipes
- New/additional structures
- Drainage ditch/channel improvements



Project Overview | City of Orangeburg – Adden Street

Project Location:

Adden Street is located in the floodplain just one block northwest of Sunnyside Canal.

Project Description:

This paved channel conveys runoff for the west side of Orangeburg into the North Edisto River. The existing stormwater system currently becomes surcharged with events greater than 2-to-5 yr storms. During normal and heavy rainfall, Adden Street floods becoming impassable for residents and emergency responders and the residential properties flood.

Proposed solution should achieve flood protection from a 25year, 24-hour storm or greater, if feasible, via grey and green infrastructure improvements such as:

- New/upsized stormwater pipes
- New/additional structures
- New curb & gutter
- Drainage ditch/channel improvements



Procurement Overview | Orangeburg Stormwater Improvements

Scope of Work and Deliverables:

1. Field Survey

.

- 2. Utility Coordination
- 3. Hydraulic Design
- 4. Preliminary Design and Conceptual Cost Estimate
 - 30% conceptual cost estimate submitted to SCOR & owners
 - 60% design plans/updated cost estimate submitted to SCOR & owners
 - 90% design plans/updated cost estimate submitted to SCOR & owners
- 5. Identify and Develop Easement Exhibits for all temporary and permanent easements
- 6. Public Outreach
- 7. Benefit Cost Analysis (BCA) for Final Design
- 8. Environmental Review in compliance with 24 CFR Part 58 req's
- 9. Analysis of downstream impacts
- 10. Final Design Plans
 - Design Drawings & Project Manual for all construction phases
 - Final Construction Cost Estimate
 - SWPPP
 - Permits
 - As-Built Drawings and O&M Manual
- 11. Assist SCOR during the bid process
- 12. Construction Administration
- 13. Coordination with the South Carolina Office of Resilience's Mitigation Department for the duration of the contract

Engineering Services Procurement Anticipated Schedule		
RFQ Issuance	June 24, 2025	
Non-Mandatory Pre- Submittal Conference	July 07, 2025 @ 1:00 PM	
RFQ Submittal Deadline	July 24, 2025 @ 4:00 PM	
Review Firm Submittals	August 2025	
Interview Selected Firms	September 2025	
Negotiations and Contract Execution	October/November 2025	
Est. Notice to Proceed	October/November 2025	

Project Schedule | Orangeburg Stormwater Improvements

Anticipated Project Schedules Orangeburg Stormwater Improvements		
Procure Engineering & Environmental Review Services	October 2025	
Begin Design & Environmental Review	November 2025	
Design, Environmental & Permitting Complete (365 days*)	November 2026	
Bid for Construction	January/February 2026	
Construction Complete	September 2027	
Grant Closeout	December 2028	

Schedule Notes:

- ✓ RFQ: 365 days for design*
- ✓ OSE must review final design and project manual (+/- 45 days)
- ✓ Actual construction schedule will be determined following design
- ✓ OSE mandatory 12-month corrective work period from substantial completion
- The three projects may be designed, permitted and put out for bid simultaneously, or they may deviate from one another depending on each project's unique requirements and circumstances

RFQ Questions & Responses | Orangeburg Stormwater Improvements

Q1: Adden Street was not included in the HH Study. Is there a conceptual design available for this one, and if so, could you provide it?

R: As outlined in the RFQ, Adden Street is included in the City of Orangeburg Storm Drainage Plan. The conceptual designs are available via the study, which can be found here:

<u>https://scor.sc.gov/sites/scor/files/Documents/City%20of%20Orangeburg%20-</u> %20Stormwater%20Drainage%20Study%20-%20Final%20Report%20for%20Website.pdf

Q2: Can you provide as-built drawings or previous design drawings of the areas in question?

R: As-built drawings/design drawings are not readily available from SCOR for the existing systems in the three identified project areas. The selected engineer will be required to obtain information on the existing systems through field survey and records research.

Q3: Is information on existing utilities available through GIS or other means?

R: GIS data on existing utilities is available through the Department of Public Utilities owned by the City of Orangeburg, which serves the greater Orangeburg area. Utility coordination is included in the scope of services being procured for this RFQ.

RFQ Questions & Responses I Orangeburg Stormwater Improvements

Q4a: If we respond to this solicitation, may staff who participated in the study be part of the team for this design project? Q4b: If so, and if we are selected to interview, may those staff also participate in the interview?

R: SCOR asks that the same engineers who prepared BCAs not be included among the proposed staff for the advertised project(s). No firms are precluded from submitting qualifications for this advertisement, including companies involved in past planning studies. State procurement regulations prevents architects or engineers who perform design work from performing construction work on the same project. (SC Code § 11-35-3245 prohibits architects or engineers who perform design work on a project under a contract awarded pursuant to § 11-35-3220 or § 11-35-3230 from also performing construction work on that project.)

Q5: Does SCOR anticipate public engagement will be done all together or done separately for each project?

R: Public engagement will be flexible – SCOR will consider cost efficiency, proximity/geographical relationship and stakeholder input to determine the best approach to public outreach for all the projects grouped under D30-N055-PG.

Questions?